

**Board of Commissioners** 

Office: (541) 766-6800 Fax: (541) 766-6893

4500 SW Research Way Corvallis, OR 97333 bentoncountyor.gov

#### **AGENDA**

#### BENTON COUNTY BOARD OF COMMISSIONERS

Tuesday, May 7, 2024, 9 AM

How to Participate in the Board of Commissioners Meeting					
Zoom Video Click for Zoom link info Click for YouTube LiveStream link					
In-person: Kalapuya Building, 4500 SW Research Way, Corvallis, Oregon					

The meeting location is accessible to persons with disabilities. A request for an interpreter for the hearing impaired or for other accommodations for persons with disabilities should be made at least 48 hours before the meeting by contacting the Board of Commissioners Office at 541-766-6800 or 800-735-2900 TTY, by email <a href="mailto:bocinfo@bentoncountyor.gov">bocinfo@bentoncountyor.gov</a>, or on the County's website at <a href="https://boc.bentoncountyor.gov/contact/">https://boc.bentoncountyor.gov/contact/</a>.

The Board of Commissioners may call an executive session when necessary pursuant to ORS 192.660. The Board is not required to provide advance notice of an executive session; however, every effort will be made to give notice of an executive session. If an executive session is the only item on the agenda for the Board meeting, notice shall be given as for all public meetings (ORS 192.640(2)), and the notice shall state the specific reason for the executive session as required by ORS 192.660.

#### 1. Call to Order and Introductions

#### 2. Review and Approve Agenda

Chair may alter the agenda

#### 3. Proclamations

- 3.1 Proclaiming May 2024 as Wildfire Awareness Month, Proclamation P2024-008 Bryan Lee, Sheriff's Office
- 3.2 Proclaiming May 2024 as Historic Preservation Month in Benton County, Proclamation P2024-009 Adrienne Fritze, Benton County Historic Resources Commission

#### 4. Comments from the Public

Time restrictions may be imposed on public comment, dependent on the business before the Board of Commissioners. Individual comment may be limited to three minutes.

#### 5. Work Session

- 5.1 20 minutes Quarterly Update from Corvallis-Benton Economic Development Office
   Christopher Jacobs, Corvallis-Benton Economic Development Office; Paul Bilotta,
   Corvallis Community Development
- 5.2 10 minutes American Rescue Plan Act Expense Review Jeramie Martin, Financial Services

#### 6. New Business

- 6.1 15 minutes Acceptance of Easements for the Corvallis to Albany Path: Pilkington Avenue to Merloy Avenue Laurel Byer, Public Works
- 6.2 20 minutes Discussion Regarding Supplemental Budget 241101, Amending the Community Health Centers Budget, Resolution No. R2024-006 – Rick Crager, Assistant County Administrator; Debbie Sessions, Jenn Ambuehl; Financial Services

#### 7. Announcements

#### 8. Other

ORS 192.640(1) "...notice shall include a list of the principal subjects anticipated to be considered at the meeting, but this requirement shall not limit the ability of a governing body to consider additional subjects."

### **PROCLAMATIONS**



# BEFORE THE BOARD OF COUNTY COMMISSIONERS FOR THE STATE OF OREGON, FOR THE COUNTY OF BENTON

In the Matter of Proclaiming May 2024 as Wildfire Preparedness Month in Benton County	) Proclamation No. P2024-008
The threat of wildfires greatly impacts our entire reand the impact of climate change has greatly incre	egion including the residents of Benton County, Oregon ased the risk of wildfires in Oregon.
When individuals take responsibility for preparing survival and return to normalcy following a disaste	their families and their communities, the chance of er is greatly increased.
Wildfire Preparedness Month was designed to brir	ng awareness of the threat of wildfires to our communities.
	Management Division partners with federal, state, local, o inform individuals on how to take action, through our ises.
Residents, businesses, and visitors of Benton Courtheir family and friends to also do so, by participat	nty are urged to plan ahead for all disasters and encourage ting in annual readiness events and drills.
Benton County Emergency Management and Bent continue to participate in monthly training and exe	ton County Emergency Operations Center staff will ercises and planning activities.
	s Wildfire Preparedness Month in Benton County, and all encouraged to develop their own emergency preparedness servance.
Adopted this 7 <sup>th</sup> day of May, 2024. Signed this 7 <sup>th</sup> day of May, 2024.	
	BENTON COUNTY BOARD OF COMMISSIONERS
	Xanthippe Augerot, Chair
	Nancy Wyse, Vice Chair
	Pat Malone, Commissioner



## BEFORE THE BOARD OF COMMISSIONERS FOR THE STATE OF OREGON, FOR THE COUNTY OF BENTON

### **WORK SESSIONS**

# **Corvallis Benton County Economic Development Office**

Q3 Update- May 7th, 2024

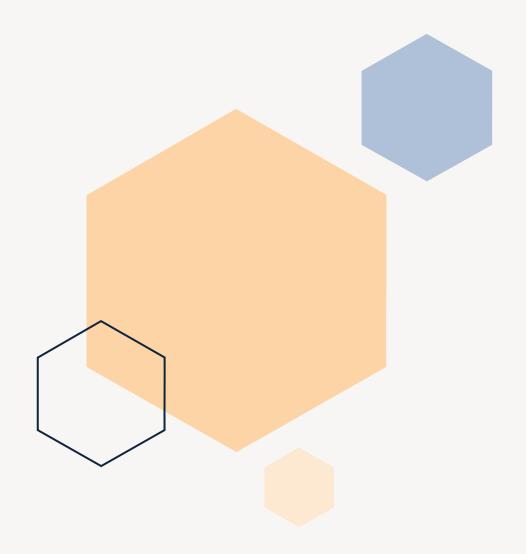
Benton County Board of Commissioners





# **5 Core Strategies**<br/>**Identified**





Strategy 1: Utilize new and existing tools such multi-unit property tax exemptions, enterprise zones, opportunity zones, TIF districts and public-private partnerships to grow the property tax base throughout Benton County.

Goal 1.a: Measure tax base growth in Benton County and report on how economic development programs are being utilized annually.

Goal 1.b: Effectively manage and encourage adoption of tools aimed at encouraging mixed use development, industrial development, and housing and assist with marketing those development opportunities for vacant and underutilized property.

Goal 1.c: Effectively manage the Airport Industrial Park and market development opportunities to encourage new construction.



# Strategy 2: Develop a modern business retention and expansion program to support and grow traded sector businesses.

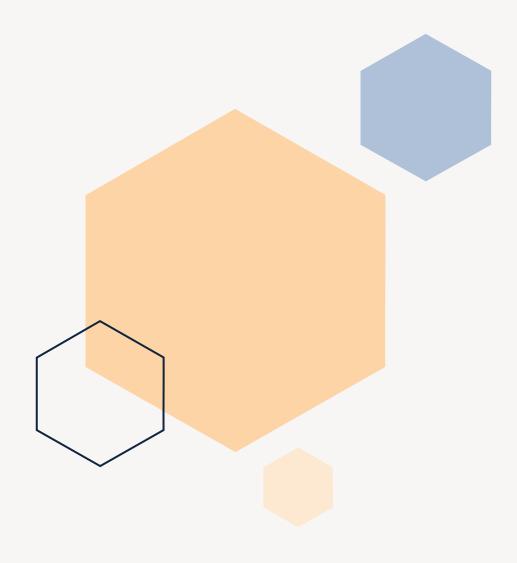
Goal 2.a: Create a business registry for all commercial and industrial properties in Benton County and use this information to track key data points like vacancy rate or employment by sector and communicate more effectively.

Goal 2.b: Support businesses navigating the development review process and seek to provide grant and loan opportunities.

Goal 2.c Work closely with Oregon State University Tech Hub to incubate innovative technologies and foster research commercialization to capture the long-term economic benefits for the local community. Goal 2.d: Collaborate with ATAMI, the OSU Advantage Accelerator, the Foundry, Oregon RAIN, Willamette Valley Capital and the Willamette Innovators Network to support the entrepreneurship ecosystem.

Goal 2.e: Conduct a survey regarding potential incentives and barriers. This data will help us assess the business climate and identify business needs, barriers, and opportunities and will be shared with EDC and Benton County.

Goal 2.f: Develop and launch a centralized online portal that provides information for businesses to locate or expand in Benton County.



Strategy 3: Bolster businesses in target and emerging sectors (food & beverage; agriculture & agritourism; science, research & technology).

Goal 3.a: Grow our Countywide participation in Oregon Main Street program and other initiatives aimed at placemaking and seeking grant opportunities that benefit local businesses.

Goal 3.b: Collaborate with partners such as the various Chambers of Commerce, Visit Corvallis, RAIN, and Small Business Development Center to provide services that support local businesses and entrepreneurs.

Goal 3.c: Cultivate local food hub with a focus on business development and creating new commercial opportunities within the food system.

Goal 3.d: Work closely with beverage and agriculture sectors and partners, such as Visit Corvallis to implement projects such as the Mid-Willamette Food Trail and events that highlight agriculture businesses in Benton County.

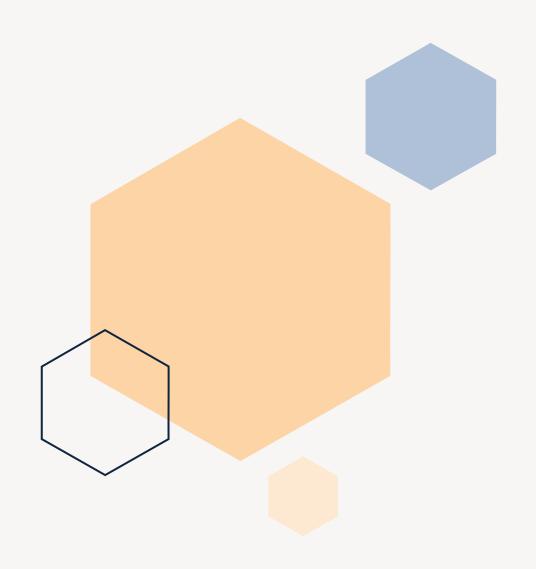


Strategy 4: Competitive Benchmarking – The EDO will conduct an inventory of all commercial and industrial zoned properties and analyze land use policy to best meet market demands.

Goal 4.a: Oregon Prospector will be 100% accurate and updated to reflect current environmental conditions, available infrastructure, zoning, and property owner information in Benton County

Goal 4.b: Leverage State and Regional partnerships with organizations such as Business Oregon that offer grant resources to document industrial land conditions and market those development opportunities.

Goal 4.c: Study and identify best practices statewide to recommend land use reform and other policies that help provide a competitive advantage in Benton County.



Page 14 of 65
Strategy 5: Support regional economic development planning and workforce development efforts with partners like Oregon Works and Oregon Cascade West Council of Governments

Goal 5.a: Participate and support regional efforts such as Innovation Hub and Comprehensive Economic Development Strategy (CEDS).

Goal 5.b: Support initiatives and partnerships that benefit workforce development, childcare, and housing affordability.



# FY23/24 Reporting Metrics

Performance Measures:	PY	TARGET	Q1	Q2	Q3	Q4	YTD
Business retention, expansion and outreach contacts to Benton County companies	83	100	17	32	25		74



# FY 24/25 Proposed Reporting Metrics

#### Land Use Inventory

- 1. What percentage of commercial or industrial zoned properties are vacant or underutilized?
- 2. How much are property taxes from commercial or industrial zoned properties increasing annually due to new construction?

#### **Economic Toolkit Utilization**

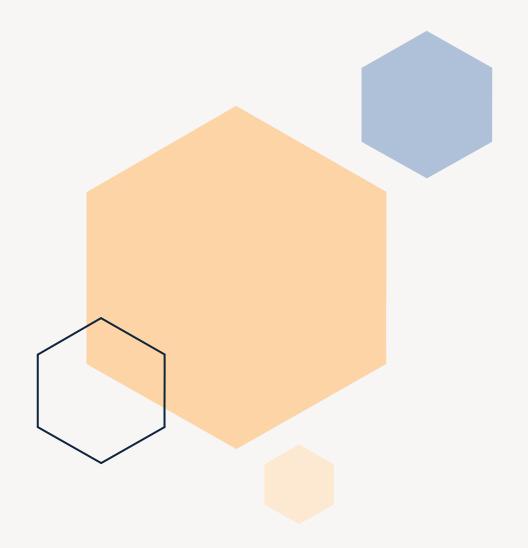
Which economic development incentives are businesses using each quarter?

#### **Business Registry**

- 1. How many businesses exist in the County and what are the most common types?
- 2. Which industries are growing or shrinking most countywide?
- 3. How many employees work in the County across different types of businesses?

#### **Business Retention and Expansion**

1. What services are most utilized during BRE touch points?



### Countywide Initiatives Underway

**Broadband Project** 

Oregon Cascade West Council of Governments – Innovation Hub

Microfluidic Tech Hub

**Adair Living History Grant** 

280k Business Grants Distributed



# South Corvallis Food Hub Updates

Presentation due from Consultant to Board of Commissioners on May 21, 2024

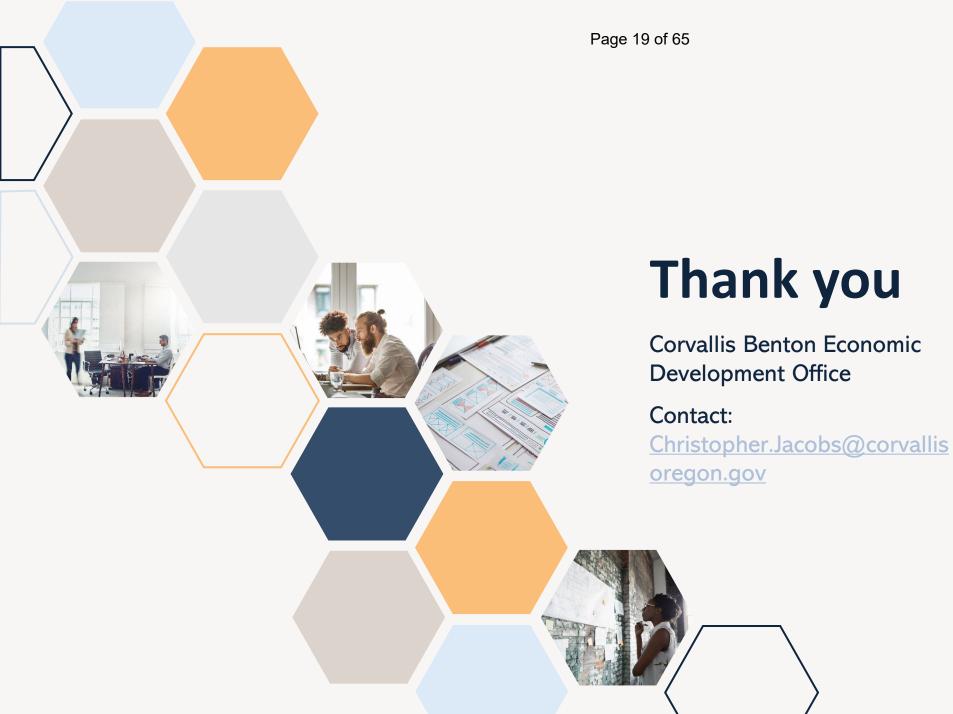
- -Comprehensive Facility Needs Assessment.
- -Feasibility Study and Gaps Analysis Complete.

Request for Proposals – South Corvallis Food Hub Grant Program to be released in May with bids due back by end of June/early July.

Public Meetings held at Noon on April 23 and 6pm on April 25.

- -In person (Tunison) or virtual options available.
- -Live Spanish translation services at both meetings.

Partnership with Small Business Development Center to support businesses wishing to respond to request for proposal with technical writing services.



#### **BOC Agenda Checklist Master**

#### Agenda Placement and Contacts

Suggested Agenda 05/07/24

View Agenda Tracker

Suggested Placement \* Work Session

Department\* Finance

Contact Name \* Jeramie S Martin

Phone Extension \* 5417666125

**Meeting Attendee** 

Jeramie S Martin

Name \*

#### Agenda Item Details



Item Title \* ARPA (American Rescue Plan Act) Expense

Item Involves\*

Check all that apply

- Appointments
- ✓ Budget
- □ Contract/Agreement
- □ Discussion and Action
- Discussion Only
- Document Recording
- ☐ Employment
- Notice of Intent
- Order/Resolution
- ☐ Ordinance/Public Hearing 1st Reading
- □ Ordinance/Public Hearing 2nd Reading
- Proclamation
- □ Project/Committee Update
- Public Comment
- Special Report
- Other

Estimated Time \*

10 minutes

Board/Committee Involvement\*

Yes

No

#### Page 21 of 65 Advertisement\* © Yes

No

				- F
Issues	and	Fiscal	Impact	

Page 22 of 65

Item Issues and Description

Identified Salient To provide an updated expense report on the benefits of ARPA funds for the

Issues\* community and County.

Options \* None: update only.

Fiscal Impact \*

O Yes No

# 2040 Thriving Communities Initiative

Mandated	0	Yes
Service?*	0	No

#### 2040 Thriving Communities Initiative

Describe how this agenda checklist advances the core values or focus areas of 2040, or supports a strategy of a departmental goal.

To review the initiative, visit the website HERE.

#### Values and Focus Areas

Check boxes that reflect each applicable value or focus area and explain how they will be advanced.

OHOOK DOXOO that folloo	t ddorr appridable varae or loode area aria explain flow they will be advanted.
*	
Core Values*	Select all that apply.
	✓ Vibrant, Livable Communities
	✓ Supportive People Resources
	✓ Diverse Economy that Fits
	▼ Community Resilience
	<b>▼</b> Equity for Everyone <b>P</b> Equity fo
	□ N/A
Explain Core Values Selections *	These funds have been used to provide critical infrastructure updates, community supports in a culturally relevant manner, and targeted projects to enhance the lives of residents.
Focus Areas and	Select all that apply.
Vision *	Community Safety
	☐ Emergency Preparedness
	☐ Outdoor Recreation
	Prosperous Economy
	☐ Environment and Natural Resources
	☐ Mobility and Transportation
	☐ Housing and Growth
	☐ Arts, Entertainment, Culture, and History
	Food and Agriculture
	☐ Lifelong Learning and Education
	▼ N/A
Explain Focus Areas and Vision Selection*	Expense Report

# Recommendations and Motions Page 24 of 65

#### Item Recommendations and Motions

Staff N/A
Recommendations\*

Work Session I move to ...

Motions \* N/A

#### **Staff Recommendation**

N/A

#### **Meeting Motion**

N/A

#### Attachments, Comments, and Submission

#### Item Comments and Attachments

Attachments Upload any attachments to be included in the agenda, preferably as PDF files. If more than one

attachment / exhibit, please indicate "1", "2", "3" or "A", "B", "C" on the documents.

BOC - ARPA Plan Update May 24.pptx 1.36MB

1.00h

Comments (optional) If you have any questions, please call ext.6800

Department DEBBIE SESSIONS
Approver

1. Department A	pproval	5.
Comments		
Signature	Debbie Sessions	
Counsel Appr	oval	
Comments		
Signature	Vance H. Choney	
County Admin	istrator Approval	
Comments		
Signature	Rachel L'McEneny	
4.		
BOC Final App	proval	
Comments		
Signature	Ananda Hakepeace	



# American Rescue Plan Act

ARPA Expense Review



Jeramie Martin, Grant Manager

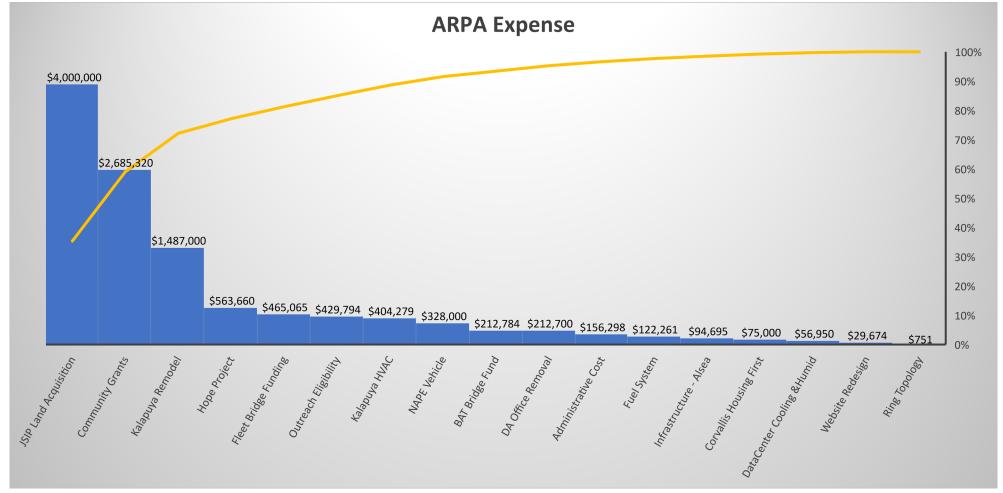
May 2024

# Background

- In May 2021, Benton County was awarded \$18,086,520 of funding from the U.S. Treasury authorized by the American Rescue Plan Act (ARPA).
- The funding is available to eligible state, local, territorial, and Tribal Governments in addressing the impacts of the pandemic
- Funding is aimed to meet the following purposes:
  - ✓ Support urgent COVID-19 response efforts to continue to decrease spread of the virus and bring the pandemic under control;
  - ✓ Replace lost public sector revenue to strengthen support for vital public services and help retain jobs;
  - ✓ Support immediate economic stabilization for households and businesses; and,
  - ✓ Address systemic public health and economic challenges that have contributed to the inequal impact of the pandemic on certain populations
- All funds must be obligated no later than December 31, 2024.



# Benton County's ARPA Expenses





# **Benton County ARPA Expenses**

Totaling \$11,324,230

Project#	Project Name	Expensed	
600005	Hope Project	\$	563,660
600006	Corvallis Housing First	\$	75,000
600008	JSIP Land Acquisition	\$	4,000,000
600010	DA Office Removal	\$	212,700
600013	BAT Bridge Fund	\$	212,784
600014	NAPE Vehicle	\$	328,000
600015	Ring Topology	\$	751
600016	Infrastructure - Alsea	\$	94,695
600018	Website Redesign	\$	29,674
600019	Kalapuya HVAC	\$	404,279
600020	DataCenter Cooling & Humid	\$	56,950
600021	Fuel System	\$	122,261
600022	Kalapuya Remodel	\$	1,487,000
600023	Fleet Bridge Funding	\$	465,065
600024	Community Grants	\$	2,685,320
310014	Outreach Eligibility	\$	429,794
	Administrative Cost	\$	156,298

- JSIP Land Acquisition is clearly the largest single expenditure at \$4.0 million
- Community Grants are the second largest single purpose allocation at approximately \$2.69 million
- The Kalapuya remodel at approximately \$1.49 million is the third largest



# **Benton County ARPA Expenses**

Totaling \$11,324,230

- Out of the allocated \$18,079,454 Benton County has expensed \$11,324,230 or 62.64%
- Benton County has obligated all ARPA funds except \$97,232 to allowable projects

 The top three ARPA investments have permitted the County to expand and develop essential services for emergency operations, community members, and infrastructure to allow easier access to public servants.



# Distribution to Community Grants

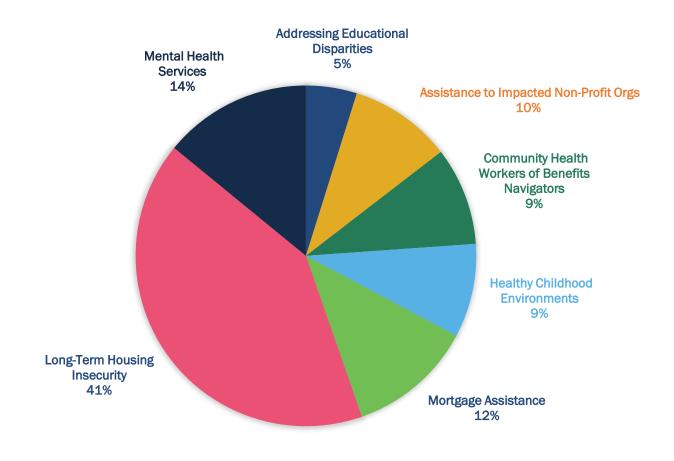
Total Allocation - \$2,685,320

#### **Awarded Grants**

19 Grant Awards in the amount of \$2,685,320 with the understanding that if funding is not fully committed.

Of the awarded grants only **1.42**% is unobligated based on reporting from the five active grantees.

14 grantees expended their awards.





# Success Story - CASA Latinos

#### Below are some programmatic highlights:

- The ARPA grant allowed Casa Latinos Unidos to expand its work with the Latino community of Benton County in ways never done before by allowing us to provide system navigation support to 400 households (approximately 1,600 individuals), to offer English and financial education classes, start a pilot micro-enterprise development, participate in health fairs and other outreach activities, and activities for children and families in summer.
- Monroe was isolated before this grant award where we now have community health visiting once a month to see Latinx low-income residents to help meet their basic needs.
- Able to attend 38 community events in Benton County reaching approximately 1,905 individuals. This includes participation in the steering committee of two Corvallis Open Streets, two health fairs with the Corvallis School District, outreach events with farmworkers in Philomath, outreach events in Monroe, a cultural celebration ("Tardeada") of the Hispanic heritage in October 2023 (300 attendees), and our summer programs at the Riverfront Commemorative Park.
- Expanded partnerships with the City of Corvallis, the City of Monroe, and Benton County. The future for our organization looks bright. Between January and June 30th 2024 we plan to start two new programs: digital communication using apps and a program to take Latinx families to downtown Corvallis, visiting businesses, the City Hall, and County offices.
- Expand financial and English education classes to Monroe and Philomath and will scale-up our micro-enterprise incubator to approximately 10 families (from the current two in the pilot phase of this project).



# Success Story - Philip of ath Youth Activities Club

- Philomath Youth Activities Club (PYAC) provides childcare services for after-school and summer for low to moderate income families:
  - Provided services to 66 individual children
  - A skills trainer has been able to work with children in small groups on skill building, problem solving, and social emotional skills.
  - The skills trainer supports and teaches the staff in Collaborative Problem Solving as well as ACT Limit Setting.
  - Recruit a bi-lingual (Spanish/English) teacher
- Benton County funding has been critical to providing the skilled staffing required to support the healthy development of the future.





# At your service, Benton every day.











### **NEW BUSINESS**

## **BOC Agenda Checklist Master**

Estimated Time \*

Board/Committee

Involvement\*

15 Minutes

O Yes

No

## Agenda Placement and Contacts

Suggested Agenda 05/07/24 View Agenda Tracker Suggested **BOC Tuesday Meeting** Placement \* Department\* Public Works Contact Name \* Laurel Byer Phone Extension \* 6013 **Meeting Attendee** Laurel Byer Name \* Agenda Item Details Item Title \* Acceptance of Easements for the Corvallis to Albany Path: Pilkington Avenue to Merloy Avenue Item Involves\* Check all that apply Appointments Budget Contract/Agreement Discussion and Action Discussion Only Document Recording Employment Notice of Intent Order/Resolution Ordinance/Public Hearing 1st Reading ☐ Ordinance/Public Hearing 2nd Reading Proclamation Project/Committee Update Public Comment Special Report Other

## Page 38 of 65

Advertisement\* No

## Issues and Fiscal Impact

### Item Issues and Description

#### **Identified Salient** Issues\*

The following is a list of easements obtained for the Corvallis to Albany Path:

Page 39 of 65

Pilkington to Merloy Avenue:

Public Utility and Access Easement for a Multiuse Path from Soraya Vanessa

Delgado

Public Utility and Access Easement, Temporary Easement for Construction for a

Multiuse Path from Timothy E. Winn and Christine M. Winn.

Documents are needed to complete the construction of the segment of the Corvallis to Albany Path from Pilkington Avenue to Merloy Avenue. There is one

remaining property to be acquired that is still, technically, in negotiation.

#### Options \*

- 1) Accept the easement documents.
- 2) Take no action.

### Fiscal Impact \*

- C Yes
- No

# 2040 Thriving Communities Initiative

Mandated	0	Yes
Service?*	•	No

## 2040 Thriving Communities Initiative

Describe how this agenda checklist advances the core values or focus areas of 2040, or supports a strategy of a departmental goal.

To review the initiative, visit the website HERE.

#### Values and Focus Areas

Check boxes that reflect each applicable value or focus area and explain how they will be advanced.

Core Values *	Select all that apply.
	∇ Vibrant, Livable Communities
	□ Supportive People Resources
	☐ High Quality Environment and Access
	□ Diverse Economy that Fits
	Community Resilience
	Equity for Everyone
	✓ Health in All Actions
	□ N/A

## Selections \*

Explain Core Values Providing alternatives for transportation, whether it be transit based or bicycle and pedestrian based, is a key component of meeting a core value of a livable community with equitable options for all. It also encourages healthier lifestyles by creating opportunities for the public to use facilities that are outside a normal road or highway setting. The ultimate build-out of the Corvallis-Albany Multiuse Path will connect the two communities on a lower stress network so that all ages and abilities will be able to utilize the path.

#### Focus Areas and Vision \*

Select all that apply. Community Safety ☐ Emergency Preparedness Outdoor Recreation Prosperous Economy Environment and Natural Resources ✓ Mobility and Transportation Housing and Growth ☐ Arts, Entertainment, Culture, and History Food and Agriculture Lifelong Learning and Education

## and Vision Selection \*

■ N/A

Explain Focus Areas The focus areas and vision feed into the above core values as outdoor recreation is a key component of livable communities. The proposed path encourages healthier lifestyles by creating opportunities for the public to use facilities that are outside and in an incredible setting here in the Valley. The ultimate build-out of the Corvallis-Albany Multiuse Path will connect the two communities on a lower stress network so that all ages and abilities will be able to utilize the path. The path will also encourage additional bicycle commuting between the two communities thereby reducing the number of cars on the highway and reducing greenhouse gas emissions.

# Recommendations and Motions Page 41 of 65

### Item Recommendations and Motions

Staff

Staff respectfully recommends the Board accept and approve the Public Utility and Recommendations\* Access Easements and Temporary Easement for Construction for the Corvallis to Albany Path: Pilkington Avenue to Merloy Avenue.

Meeting Motions\*

I move to ...

...accept and approve the Public Utility and Access Easements and Temporary Easement for Construction for the Corvallis to Albany Path: Pilkington Avenue to Merloy Avenue.

## Staff Recommendation

Staff respectfully recommends the Board accept and approve the Public Utility and Access Easements and Temporary Easement for Construction for the Corvallis to Albany Path: Pilkington Avenue to Merloy Avenue.

## **Meeting Motion**

I move to accept and approve the Public Utility and Access Easements and Temporary Easement for Construction for the Corvallis to Albany Path: Pilkington Avenue to Merloy Avenue.

## Attachments, Comments, and Submission

#### Item Comments and Attachments

Attachments Upload any attachments to be included in the agenda, preferably as PDF files. If more than one

attachment / exhibit, please indicate "1", "2", "3" or "A", "B", "C" on the documents.

Copy of Easements Corvallis-Albany Multi Use

554.28KB

Path.pdf

Comments (optional) Laurel will bring original documents to be signed.

If you have any questions, please call ext.6800

Department GARY STOCKHOFF
Approver

Department Ap	oproval	5.
Comments		
Signature	Gary Stockhoff	
Counsel Appre	oval	
Comments		
Signature	Vance M. Choney	
3. County Admin	nistrator Approval	
Comments	notrator Approvar	
Signature	Rachel L'McEneny	
4.		
BOC Final App	proval	
Comments		
Signature	Hauka Kwiatkowski	

AFTER RECORDING RETURN TO: Benton County Public Works 360 SW Avery Avenue Corvallis, Oregon 97333

# PUBLIC UTILITY AND ACCESS EASEMENT FOR A MULTI-USE PATH

KNOW ALL PERSONS BY THESE PRESENTS, that Soraya Vanessa Delgado, hereinafter referred to as Grantor, is the owner of real property described herein and does hereby and forever grant unto Benton County, a Political Subdivision in the State of Oregon, hereinafter referred to as the County, a permanent Public Utility and Access Easement for a multi-use path used by utilities, pedestrians and bicycles, on that certain real property described in document 2021-612009 Benton County Deed Records Benton County, Oregon, over and along the full length and width of the premises described as follows; to wit:

#### REFER TO ATTACHED EXHIBIT "A" and Map Public Utility and Access Easement

With the right, privilege, and authority, to said County, to construct, maintain, replace, reconstruct, and/or remove the access facilities and including the right to public utility companies to install, maintain, and repair public utilities, with all appurtenances incident thereto or necessary therewith, on, under and across the said premises, on said easement described in EXHIBIT "A", and to cut and remove from said easement any trees and other obstructions which may endanger the safety or interfere with the construction, use or maintenance of said easement and the right of ingress and egress to, over, and from the above described premises at any and all times for the purpose of doing anything necessary, useful, or convenient for the enjoyment of the easement hereby granted.

The County and public utility companies shall, upon each and every occasion that construction, maintenance, reconstruction, replacement, or removal occurs, restore the premises of the Grantor and any improvements disturbed by said activities to a condition as near as practicable as they were prior to any such installation or work.

Grantor reserves the right to use the surface of the premises for walkways, driveways, and related purposes that are consistent with the construction, use, and maintenance of said facility on the premises. No building or permanent structure that would enjoin the County or public utility companies from the intended purpose of this easement shall be placed on the premises.

EXHIBIT A - Page 1 of 2

File B005 Drawing RW9687M October 3, 2023

#### Parcel 1 - Permanent Easement for Multi-use Path and Utilities

A parcel of land lying in the SW¼NE¼ of Section 19, Township 11 South, Range 4 West of the Willamette Meridian in Benton County, Oregon, and being a portion of that property described in a Statutory Warranty Deed to Soraya Vanessa Delgado, recorded April 29, 2021 as Instrument No. 2021-612009 of Benton County Clerk Records; said parcel being that portion of said property included in a strip of land variable in width, lying on the Easterly side of the center line of the relocated Albany-Corvallis Highway (US20), which center line is described as follows:

Beginning at Engineer's center line Station 301+59.80, said station being 3,029.74 feet South and 3.164.54 feet West of the Northeast corner of the William Taylor Donation Land Claim No. 46 situate in Section 8, Township 11 South, Range 4 West, W.M.; thence South 34° 00' 20" West 977.80 feet; thence on a 1,432.04 foot radius curve left (the long chord of which bears South 29° 46' 20" West 211.42 feet) 211.61 feet to Engineer's center line Station 313+49.21 Back equals 313+49.30 Ahead; thence South 25° 32' 20" West 768.90 feet; thence on a 5,734.58 foot radius curve left (the long chord of which bears South 23° 38' 29" West 379.79 feet) 379.86 feet to Engineer's center line Station 324+98.06 Back equals 324+98.20 Ahead; thence South 21° 44' 37" West 2,296.21 feet to Engineer's center line Station 347+94.42 Back equals 347+91.20 Ahead; thence South 21° 26' 42" West 1,781.50 feet; thence on a 11,604.07 foot radius curve left (the long chord of which bears South 20° 45' 42" West 276.78 feet) 276.79 feet to Engineer's center line Station 368+49.49 Back equals 368+49.21 Ahead; thence South 20° 04' 42" West 2,524.44 feet; thence on a spiral curve right (the long chord of which bears South 22° 16' 41" West 219.87 feet) 220.00 feet; thence on a 954.93 foot radius curve right (the long chord bears South 28° 46' 56" West 70.11 feet) 70.13 feet; thence on a spiral curve right (the long chord of which bears South 35° 17' 10" West 219.87 feet) 220.00 feet; thence South 37° 29' 09" West 287.15 feet; thence on a 7,161.97 foot radius curve left (the long chord bears South 32° 05' 39" West 1,345.94 feet) 1,347.93 feet to Engineer's center line Station 415+18.84 Back equals 415+19.39 Ahead; thence South 26° 42' 09" West 1,576.80 feet to Engineer's center line Station 430+96.19.

The width in feet of said strip of land is as follows:

Station to Station		Station	Width on Easterly Side of Center Line		
381+88.00		382+10.00	82.00		
382+10.00		382+28.00	82.00 in a straight line to 47.00		

Bearings are based on the Oregon Coordinate Reference System, Salem Zone, NAD 83 (2011) epoch 2010.00 per Benton County Survey File Number 11017.

This parcel of land contains 588 square feet, more or less, outside the existing right of way.

Parcel 2 – Permanent Easement for Multi-use Path and Utilities

EXHIBIT A - Page 2 of 2

File B005 Drawing RW9687M October 3, 2023

A parcel of land lying in the SW¼NE¼ of Section 19, Township 11 South, Range 4 West of the Willamette Meridian in Benton County, Oregon, and being a portion of that property described in a Statutory Warranty Deed to Soraya Vanessa Delgado, recorded April 29, 2021 as Instrument No. 2021-612009 of Benton County Clerk Records; said parcel being that portion of said property included in a strip of land 43.00 feet in width, lying on the Easterly side of the center line of the relocated Albany-Corvallis Highway (US20), which center line is described in Parcel 1.

This parcel of land contains 552 square feet, more or less, outside the existing right of way.

#### Parcel 3 – Permanent Easement for Multi-use Path and Utilities

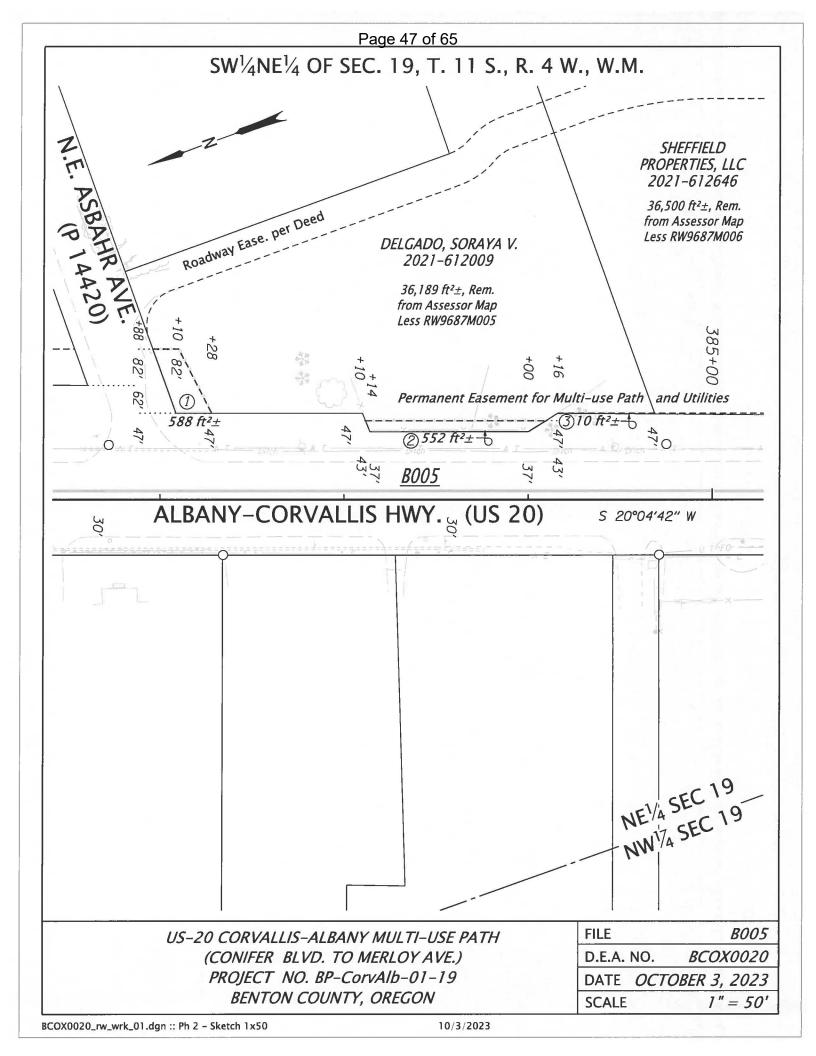
A parcel of land lying in the SW¼NE¼ of Section 19, Township 11 South, Range 4 West of the Willamette Meridian in Benton County, Oregon, and being a portion of that property described in a Statutory Warranty Deed to Soraya Vanessa Delgado, recorded April 29, 2021 as Instrument No. 2021-612009 of Benton County Clerk Records; said parcel being that portion of said property lying Southerly of a line at right angles to the center line of the relocated Albany-Corvallis Highway (US20) at Engineer's station 384+16.00 and included in a strip of land 47.00 feet in width, lying on the Easterly side of said center line, which center line is described in Parcel 1.

This parcel of land contains 10 square feet, more or less, outside the existing right of way.

REGISTERED PROFESSIONAL LAND SURVEYOR

OREGON JULY 10, 1996 PATRICK M. GAYLORD 2767

RENEWS: 06/30/2025



AFTER RECORDING RETURN TO: Benton County Public Works 360 SW Avery Avenue Corvallis, Oregon 97333

Chair, Board of Commissioners

### PUBLIC UTILITY AND ACCESS EASEMENT TEMPORARY EASEMENT FOR CONSTRUCTION FOR A MULTI-USE PATH

KNOW ALL PERSONS BY THESE PRESENTS, that **Timothy E. Winn and Christine M. Winn, as tenants by the entirety**, hereinafter referred to as Grantor, is the owner of real property described herein and does hereby and forever grant unto **Benton County, a Political Subdivision in the State of Oregon**, hereinafter referred to as the County, a Permanent Easement for Multi-Use Path and Utilities as well as a Temporary Easement for Construction for a multi-use path used by utilities, pedestrians and bicycles, on that certain real property described in document 2021-612646 Benton County Deed Records Benton County, Oregon, over and along the full length and width of the premises described as follows; to wit:

REFER TO ATTACHED EXHIBIT 'A' and Map Permanent Easement for Multi-Use Path and Utilities Temporary Easement for Construction

With the right, privilege, and authority, to said County, to construct, maintain, replace, reconstruct, and/or remove the access facilities and including the right to public utility companies to install, maintain, and repair public utilities, with all appurtenances incident thereto or necessary therewith, on, under and across the said premises, on said Permanent Easement for Multi-Use Path and Utilities described as Parcel 1 in EXHIBIT 'A', and to cut and remove from said easement any trees and other obstructions which may endanger the safety or interfere with the construction, use or maintenance of said easement and the right of ingress and egress to, over, and from the above described premises at any and all times for the purpose of doing anything necessary, useful, or convenient for the enjoyment of the easement hereby granted.

The County and public utility companies shall, upon each and every occasion that construction, maintenance, reconstruction, replacement, or removal occurs, restore the premises of the Grantor and any improvements disturbed by said activities to a condition as near as practicable as they were prior to any such installation or work.

Grantor reserves the right to use the surface of the premises for walkways, driveways, and related purposes that are consistent with the construction, use, and maintenance of said facility on the premises. No building or permanent structure that would enjoin the County or public utility companies from the intended purpose of this easement shall be placed on the premises.

It is understood that the temporary easement rights herein granted for Parcel 2 of Exhibit 'A' shall terminate three (3) years from the recording date hereof, or upon the duration of the Corvallis-Albany Multi-Use Path: Pilkington to Merloy Project, whichever is sooner.

is sooner.

It is also understood that the temporary easement herein granted does not convey any right or interest in the Parcel 2 described in Exhibit 'A', except as stated herein, nor prevent Grantor from the use of said property; provided, however that such use does not interfere with the rights herein granted.

Timothy E. Winn

STATE OF OREGON

) ss.

County of Benton

The foregoing instrument was acknowledged before me this 8 day of March, 2024

by MICH STATE AND AUGUST AND

SARAI MAE SAVUSA

NOTARY PUBLIC - OREGON COMMISSION NO. 1017215

MY COMMISSION EXPIRES 09/20/2025

EXHIBIT A - Page 1 of 2

File B004 Drawing RW9687M March 10, 2022

#### Parcel 1 - Permanent Easement for Multi-use Path and Utilities

A parcel of land lying in the W½NE¼ of Section 19, Township 11 South, Range 4 West of the Willamette Meridian in Benton County, Oregon, and being a portion of that property described in a Statutory Warranty Deed to Timothy E. Winn and Christine M. Winn, as tenants by the entirety, recorded December 11, 2018 as Instrument No. 2018-577315 of Benton County Clerk Records; said parcel being that portion of said property included in a strip of land 82.00 feet in width, lying on the Easterly side of the center line of the relocated Albany-Corvallis Highway (US20), which center line is described as follows:

Beginning at Engineer's center line Station 301+59.80, said station being 3,029.74 feet South and 3,164.54 feet West of the Northeast corner of the William Taylor Donation Land Claim No. 46 situate in Section 8, Township 11 South, Range 4 West, W.M.; thence South 34° 00' 20" West 977.80 feet; thence on a 1,432.04 foot radius curve left (the long chord of which bears South 29° 46' 20" West 211.42 feet) 211.61 feet to Engineer's center line Station 313+49.21 Back equals 313+49.30 Ahead; thence South 25° 32' 20" West 768.90 feet; thence on a 5,734.58 foot radius curve left (the long chord of which bears South 23° 38' 29" West 379.79 feet) 379.86 feet to Engineer's center line Station 324+98.06 Back equals 324+98.20 Ahead; thence South 21° 44' 37" West 2,296.21 feet to Engineer's center line Station 347+94.42 Back equals 347+91.20 Ahead; thence South 21° 26' 42" West 1,781.50 feet; thence on a 11,604.07 foot radius curve left (the long chord of which bears South 20° 45' 42" West 276.78 feet) 276.79 feet to Engineer's center line Station 368+49.49 Back equals 368+49.21 Ahead; thence South 20° 04' 42" West 2,524.44 feet; thence on a spiral curve right (the long chord of which bears South 22° 16' 41" West 219.87 feet) 220.00 feet; thence on a 954.93 foot radius curve right (the long chord bears South 28° 46' 56" West 70.11 feet) 70.13 feet; thence on a spiral curve right (the long chord of which bears South 35° 17' 10" West 219.87 feet) 220.00 feet; thence South 37° 29' 09" West 287.15 feet; thence on a 7,161.97 foot radius curve left (the long chord bears South 32° 05' 39" West 1.345.94 feet) 1.347.93 feet to Engineer's center line Station 415+18.84 Back equals 415+19.39 Ahead; thence South 26° 42' 09" West 1,576.80 feet to Engineer's center line Station 430+96.19.

Bearings are based on the Oregon Coordinate Reference System, Salem Zone, NAD 83 (2011) epoch 2010.00 per Benton County Survey File Number 11017.

This parcel of land contains 19,826 square feet, more or less, outside the existing right of way.

EXHIBIT A - Page 2 of 2

File B004 Drawing RW9687M March 10, 2022

# Parcel 2 – Temporary Easement for Construction (3 years or duration of Project, whichever is sooner)

A parcel of land lying in the W½NE¼ of Section 19, Township 11 South, Range 4 West of the Willamette Meridian in Benton County, Oregon, and being a portion of that property described in a Statutory Warranty Deed to Timothy E. Winn and Christine M. Winn, as tenants by the entirety, recorded December 11, 2018 as Instrument No. 2018-577315 of Benton County Clerk Records; said parcel being that portion of said property included in a strip of land 118.00 feet in width, lying on the Easterly side of the center line of the relocated Albany-Corvallis Highway (US20), which center line is described in Parcel 1.

This parcel of land contains 1.38 acres, more or less, outside the existing right of way.

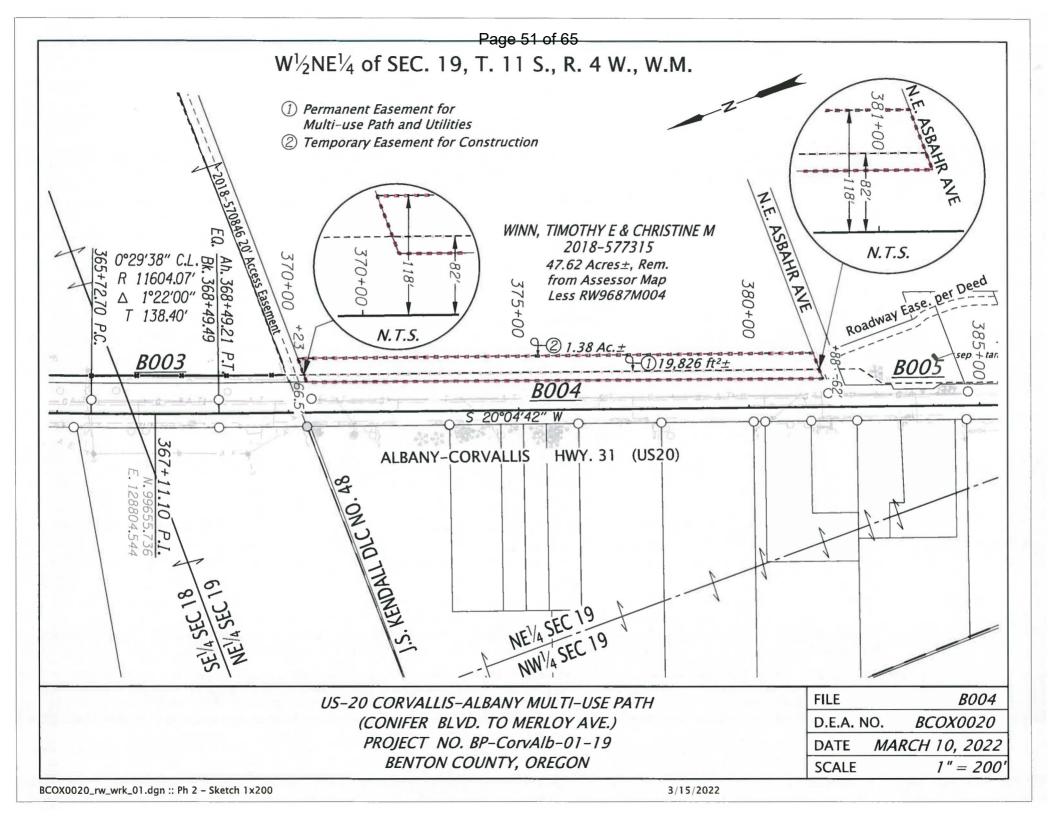
REGISTERED PROFESSIONAL LAND SURVEYOR

DIGITALLY SIGNED

Patrick M. Gaylord 2022.03.15 12:08:44-07'00'

OREGON JULY 10, 1996 PATRICK M. GAYLORD 2767

RENEWS: 06/30/2023



## **BOC Agenda Checklist Master**

## Agenda Placement and Contacts

Suggested Agenda 05/07/24

View Agenda Tracker

Suggested Placement \* Work Session and Meeting

Department\*

Finance

Contact Name \*

Jenn Ambuehl

Phone Extension \*

6257

**Meeting Attendee** 

Rick Crager, Debbie Sessions, Jenn

Name \*

Ambuehl

### Agenda Item Details



Item Title \*

Supplemental Budget 241101 for Community Health Centers, Resolution No. R2024-006

Item Involves\*

Check all that apply

- Appointments
- Budget
- ☐ Contract/Agreement
- □ Discussion and Action
- Discussion Only
- Document Recording
- ☐ Employment
- Notice of Intent
- ▼ Order/Resolution
- ☐ Ordinance/Public Hearing 1st Reading
- Ordinance/Public Hearing 2nd Reading
- Proclamation
- □ Project/Committee Update
- ▼ Public Comment
- Special Report
- Other

Estimated Time \*

20

Board/Committee Involvement\*

Yes

No

## Page 53 of 65

Names/Dates of List e

Yes

Advertisement \*

**Publications** 

List each publication name and date
Will be advertised no less than 5 days prior
to Public Hearing as required by Oregon
Budget Law.

## Page 54 of 65

## Issues and Fiscal Impact

### Item Issues and Description

# Identified Salient

Completing a rebalanced 2023-25 Community Health Centers (CHC) budget plan: The Financial Services Department, Community Health Centers, and Health Department have worked over the last three months to complete a detailed analysis of all revenues to reshoot the 2023-25 forecast. As a result of this analysis, staff is bringing forward a Supplemental budget that reduces overall estimated expenditures by \$4.3 million to be in balance with the updated revenue forecast.

#### Options \*

- 1. Approve as proposed
- 2. Modify and approve
- 3. Hold for further discussion
- 4. Do not approve

## Fiscal Impact\*

- Yes
- C No

# Fiscal Impact Description \*

Overall operating budget for CHC's will be reduced by \$4,289,043.

# 2040 Thriving Communities Initiative Page 55 of 65

Mandated	0	Ye
Service?*	•	No

## 2040 Thriving Communities Initiative

Describe how this agenda checklist advances the core values or focus areas of 2040, or supports a strategy of a

departmental goal.						
To review the initiative, visit the website HERE.						
	Values and Focus Areas					
Check boxes that reflec	t each applicable value or focus area and explain how they will be advanced.					
Core Values*	Select all that apply.					
	☐ Vibrant, Livable Communities					
	Supportive People Resources					
	High Quality Environment and Access					
	☐ Diverse Economy that Fits					
	Community Resilience					
	Equity for Everyone					
	Health in All Actions					
	<b>▼</b> N/A					
Explain Core Values Selections *	NA					
Focus Areas and	Select all that apply.					
Vision *	Community Safety					
	Outdoor Recreation					
	☐ Prosperous Economy					
	☐ Environment and Natural Resources					
	☐ Housing and Growth					
	☐ Arts, Entertainment, Culture, and History					
	Food and Agriculture					
	Lifelong Learning and Education					
	<b>№</b> N/A					
Explain Focus Areas	NA					

Selection \*

# Recommendations and Motions Page 56 of 65

#### Item Recommendations and Motions

Staff Financial Services staff recommends forwarding this item to May 21, 2024 for a

**Recommendations**\* Public Hearing and Adoption.

Work Session

I move to ...

Motions \*

...forward Supplemental Budget 241101 for Community Health Centers to the May

21, 2024 Board meeting for a Public Hearing and adoption.

Meeting Motions\*

I move to ...

...adopt Resolution R2024-006 in the matter of Supplemental Budget 241101 for

Community Health Centers

## **Staff Recommendations**

Financial Services staff recommends forwarding this item to May 21, 2024 for a Public Hearing and Adoption.

## Work Session Motion for May 7, 2024

I move to forward Supplemental Budget 241101 for Community Health Centers to the May 21, 2024 Board meeting for a Public Hearing and adoption.

## Meeting Motion for May 21, 2024

I move to adopt Resolution R2024-006 in the matter of Supplemental Budget 241101 for Community Health Centers.

# Attachments, Comments, and Submission

#### Item Comments and Attachments

**Attachments** 

Upload any attachments to be included in the agenda, preferably as PDF files. If more than one

attachment / exhibit, please indicate "1", "2", "3" or "A", "B", "C" on the documents.

2023-25 Budget Supplemental Presentation -

249.21KB

241101.pptx

Resolution Supplemental Budget - 241101.docx 21.27KB

**Comments (optional)** If you have any questions, please call ext.6800

Department

DEBBIE SESSIONS

**Approver** 

Department A	pproval	5.
Comments		
Signature	Debbie Sessions	
2.		
Counsel Appro	oval	
Comments		
Signature	Vance H. Choney	
3.		
County Admir	nistrator Approval	
Comments		
Signature	Rick Crager	
	,	
4.		
BOC Final App	roval	
Comments		
Signature	Amanda Hakepeace	

## Page 59 of 65

# BEFORE THE BOARD OF COUNTY COMMISSIONERS FOR THE STATE OF OREGON, FOR THE COUNTY OF BENTON

In the Matter of Supplemental Budget Number 241101 Amending the 2023-25 Biennium Budget	) Resolution No. R2024-006
WHEREAS,	
The details of the supplemental budget actions su Benton County Board of Commissioners, and;	ammarized below have been examined by staff and the
These actions require amendments to the current changes in operating conditions, and;	biennium budget due to unforeseeable events and
Notice concerning these actions was provided as conducted a public hearing as required by law.	required by law and the Board of Commissioners have
NOW, THEREFORE, BE IT RESOLVED biennial budget are adjusted as listed below:	D, that Fund and Program appropriations of the 2023-25
In the Benton Health Center Fund	(521):
Health (25) Operations Transfers is decreased Contingency is increase	
In the East Linn Health Center Fu	nd (522):
Health Operations (25) Transfers is decreased S Contingency is increase	
Adopted this 21 <sup>st</sup> day of May, 2024.	
Signed this 21 <sup>st</sup> day of May, 2024.	
	BENTON COUNTY BOARD OF COMMISSIONERS
	Xanthippe Augerot, Chair
Approved as to form:	Nancy Wyse, Vice Chair
Vance M. Croney, County Counsel	Pat Malone, Commissioner

# 2023-25 BUDGET SUPPLEMENTAL

MAY 7, 2024



# 2023-25 CHC BUDGET REBALANCE

Budget Category	Adopted Budget	Rebalanced Budget	Budget Reduction	Percent Reduction
Benton County Clinic Services	\$38,470,346	\$36,032,338	(\$2,438,008)	(6.34%)
Linn County Clinic Services	\$8,269,627	\$7,738,539	(\$531,088)	(6.42%)
Behavioral Health Services	\$22,800,792	\$21,480,845	(\$1,319,947)	(5.79%)
Total	\$69,540,765	\$65,251,722	(\$4,289,043)	(6.17%)

## 2023-25 CHC BUDGET REBALANCE

In accordance with Oregon Budget Law, Benton County must adopt a balanced budget that identifies accounts for all revenues, including beginning balances. The Budget Law encourages local governments to build prudent amounts for contingency or reserves in its budget. The following actions are recommended to balance the 2023-25 CHC budget to align with the reduced revenue forecast.

- Reduction of \$1.0 million in Department Cost Allocation due to surplus revenue that has accumulated from vacancy savings and reduced spending.
- Reduction of 7% (\$0.3 million) in County Central Cost Allocation to help support additional budget reduction in direct services in the CHC.
- Reduce budgeted staffing costs by \$2.2 million through a combination of intentional vacancies and staff attrition.
- Reduction of \$0.8 million in transfer out from the Linn Health Center which is offset by matching revenues.
- Net Reduction of \$0.8 million in materials and supplies and transfer outs due to updated estimates, administrative actions, and shift of expense to County General Fund.
- Increase in operating contingency of \$0.8 million bringing 2023-25 operating contingency to \$2.02 million.

# 2023-25 CHC BUDGET SUMMARY

Impact of Supplemental Proposed(in millions)

Budget Categories	Adopted	Supplemental	Adjusted	% Change	
Personal Services	\$160.3	(\$2.2)	\$158.1	(1.4%)	
Materials and Supplies	\$132.8	(\$1.9)	\$130.9	(1.4%)	
Capital Outlay	\$129.7	\$0.0	\$129.7	0.0%	
Transfers	\$31.7	(\$1.0)	\$30.7	(3.2%)	
Debt	\$10.5	\$0.0	\$10.5	0.0%	
Contingency/Reserves	\$38.3	\$0.8	\$39.1	2.1%	
TOTAL	\$503.3	(\$4.3)	\$499.0	(0.9)%	

# 2023-25 CHC SUMMARY BY FUND

Impact of Supplemental Proposed(in millions)

	Benton Health Center Fund		East Linn Health Center Fund			
	Adopted	Change	Revised	Adopted	Change	Revised
Health Operations	\$59.8	(\$4.5)	\$55.3	\$5.7	\$0.4	\$6.1
Transfers	\$0.2	(\$0.2)	\$0.0	\$2.5	(\$0.8)	\$1.7
Debt Service	\$0.1	\$0.0	\$0.1	\$0.0	\$0.0	\$0.0
Contingency	\$1.2	\$0.6	\$1.8	\$0.00	\$0.2	\$0.20
TOTAL	\$61.3	(\$4.1)	\$57.2	\$8.2	(\$0.2)	\$8.0

Page 65 of 65

## 2023-25 Appropriations by Department

Department	2017-19 ACTUAL	2019-21 ACTUAL	2021-23 ADOPTED BUDGET	2023-2025 TOTAL ADOPTED BUDGET	2023-2025 SUPPLEMENTAL BUDGET 240601	2023-2025 SUPPLEMENTAL BUDGET 241101	2023-2025 TOTAL REVISED BUDGET
	A	4 4 4 4 5 4 5 4 4	4	A	•	•	4
Board of Commissioners	\$ 2,704,330.17				\$ -	\$ -	\$ 6,908,837.00
Community Development	3,904,384.92	4,475,455.70	6,362,442.00	7,784,891.00	-	-	7,784,891.00
Assessment	3,274,566.07	4,065,913.18	4,775,612.00	6,541,302.00	•	-	6,541,302.00
District Attorney	5,439,655.43	6,629,715.62	9,317,214.00	9,698,539.00	-	-	9,698,539.00
Juvenile	4,089,621.03	4,474,516.61	5,048,152.00	5,761,189.00	-	-	5,761,189.00
Law Enforcement	34,310,365.53	36,036,616.90	41,836,851.00	47,471,550.00	132,483.00	-	47,604,033.00
Records & Elections	2,322,978.36	2,425,067.60	2,865,295.00	3,308,324.00	-	-	3,308,324.00
Health Department	34,270,495.70	28,247,927.15	42,493,516.00	48,295,812.00	2,441,683.00	-	50,737,495.00
Public Works	31,563,126.25	42,785,696.81	70,265,873.00	71,147,679.00	2,628,036.00	-	73,775,715.00
Natural Areas Parks & Events	5,347,322.58	6,227,802.70	9,999,822.00	10,277,026.00	475,000.00	-	10,752,026.00
Non Departmental	13,078,568.23	28,332,329.21	93,675,816.00	133,717,444.00	11,756,313.00	-	145,473,757.00
Human Resources	1,850,414.98	2,285,729.46	2,906,507.00	4,180,021.00	-	-	4,180,021.00
Financial Services	17,380,330.18	25,986,742.65	39,130,976.00	48,328,894.00	-	-	48,328,894.00
County Counsel	723,244.24	758,744.28	883,896.00	908,123.00	-	-	908,123.00
Information Technology	6,872,979.61	7,322,201.42	9,531,177.00	12,005,964.00	•	-	12,005,964.00
Health Centers	50,563,403.58	51,939,121.66	66,595,609.00	69,540,765.00	-	(4,289,044.00)	65,251,721.00
TOTAL	\$ 217,695,786.86	\$ 256,938,852.86	\$ 411,814,674.00	\$ 485,876,360.00	\$ 17,433,515.00	\$ (4,289,044.00)	\$ 499,020,831.00

# BUDGET SUMMARY BY DEPARTMENT